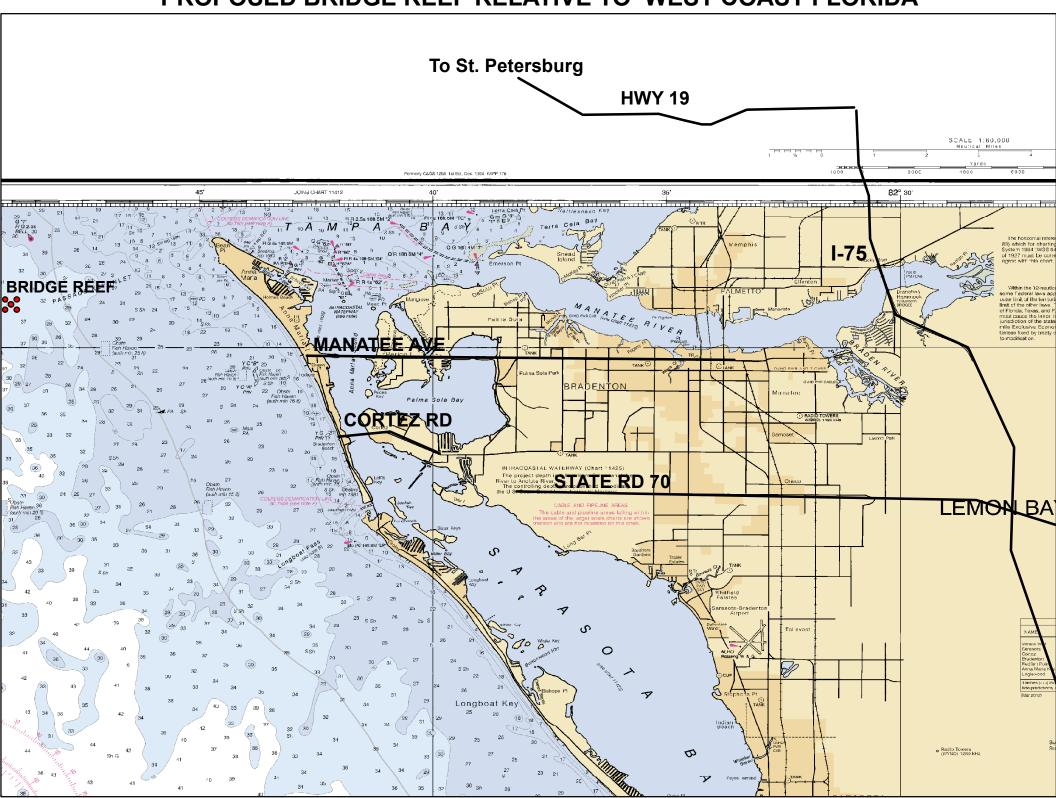
PROPOSED BRIDGE REEF RELATIVE TO WEST COAST FLORIDA



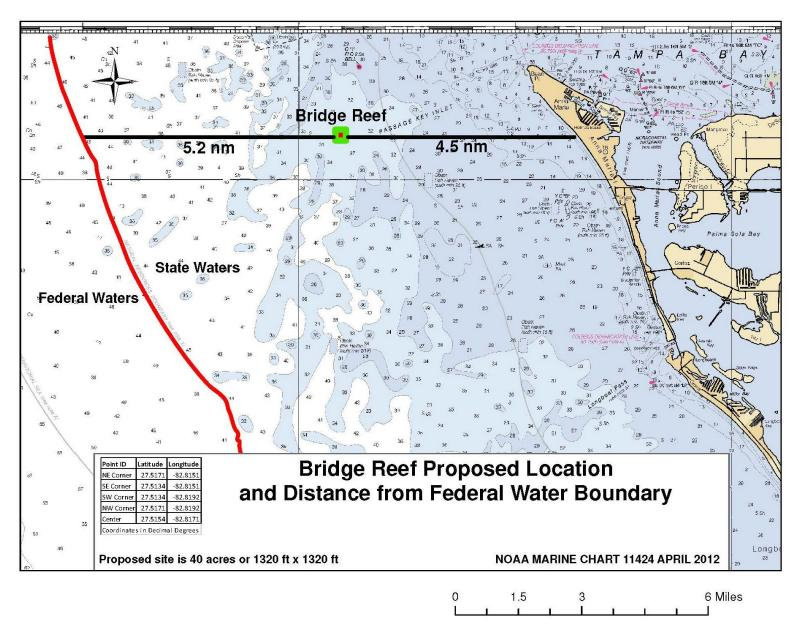


Figure 1. Proposed location for Bridge Reef in relation to shoreline and federal waters.

PROPOSED BRIDGE REEF OVERLAY ON NOAA CHART

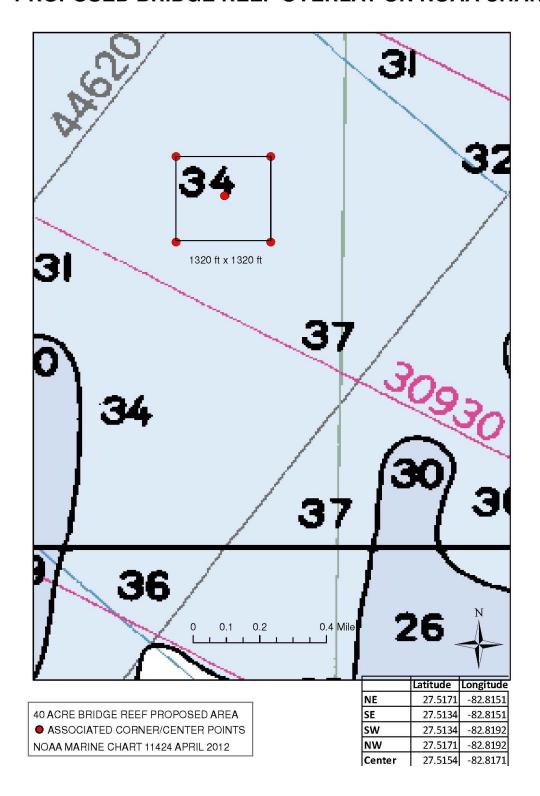


Figure 2. Coordinates for perimeter and center point of proposed Bridge Reef location overlaid onto NOAA marine chart.

2012 SFWMD Seagrass Coverage

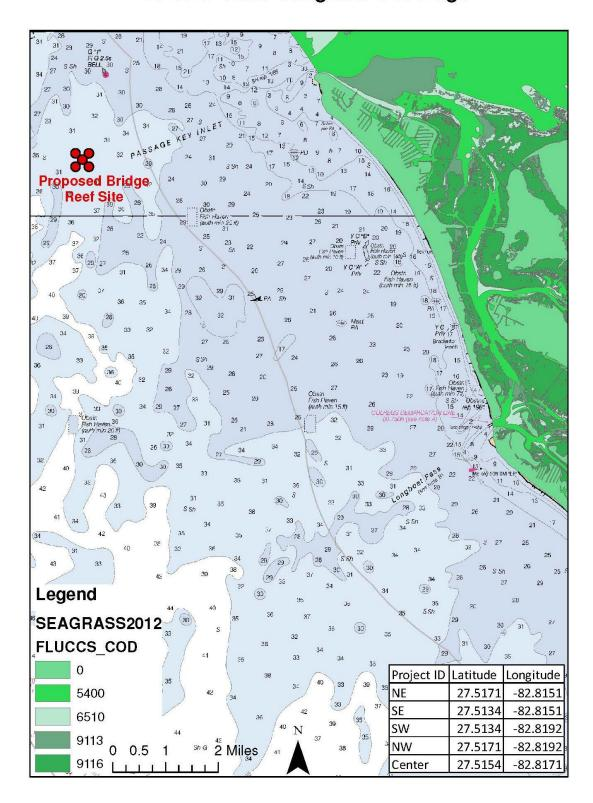


Figure 3. Seagrass coverage relative to the propsed Bridge Reef site.

MANATEE COUNTY ARTIFICIAL REEFS RELATIVE TO THE PROPOSED BRIDGE REEF

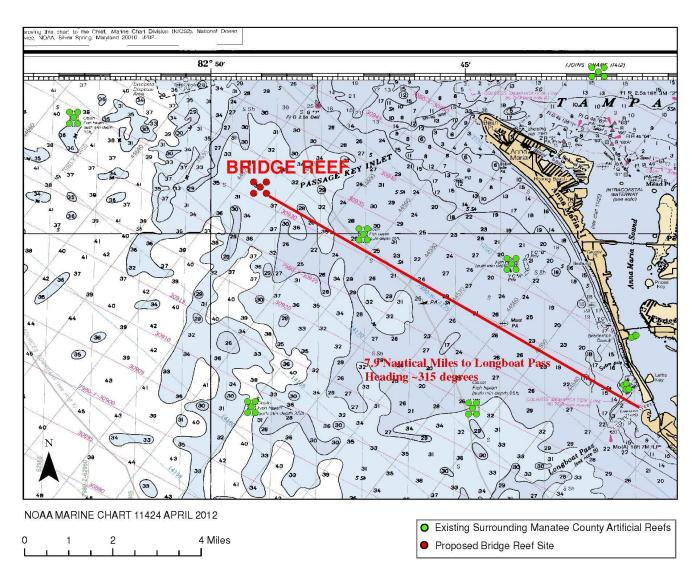


Figure 4. Manatee County existing Artificial Reefs relative to the proposed Bridge Reef Site.

Bridge Reef Depth Contours

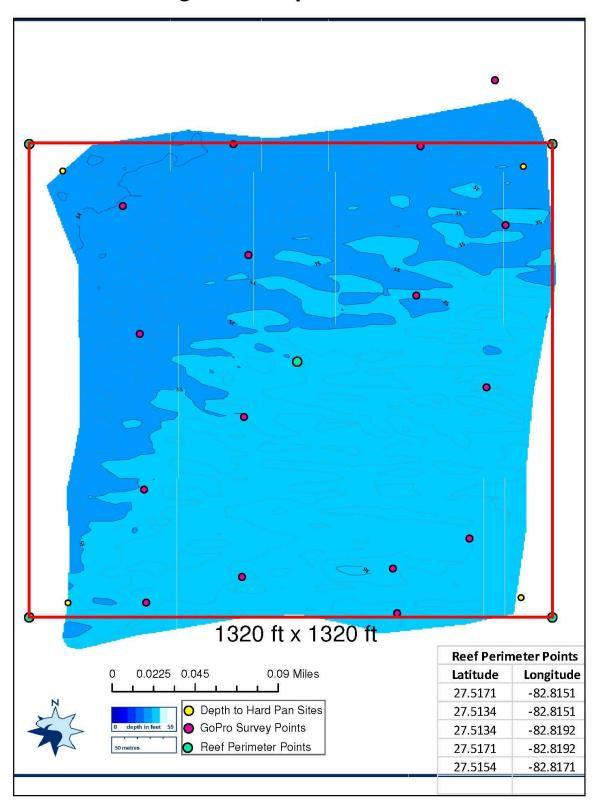


Figure 5. Bridge Reef depth contour map.

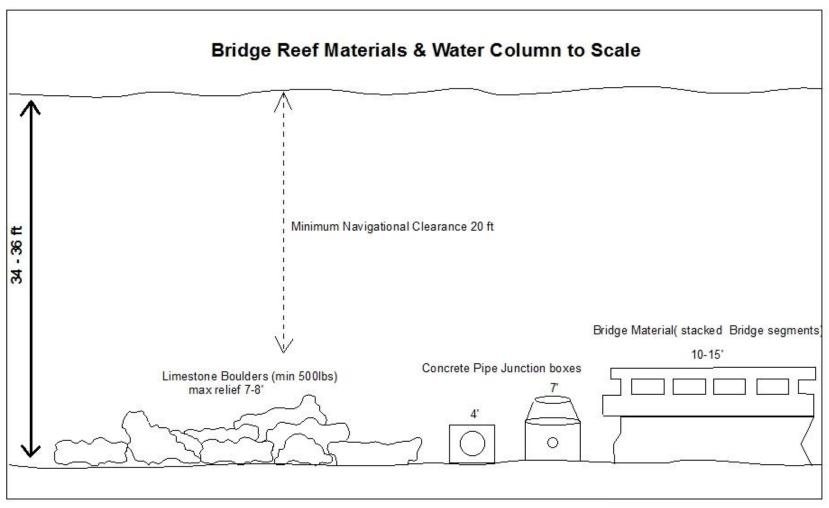


Figure 6. Drawing of materials to be used during Bridge Reef deployment.

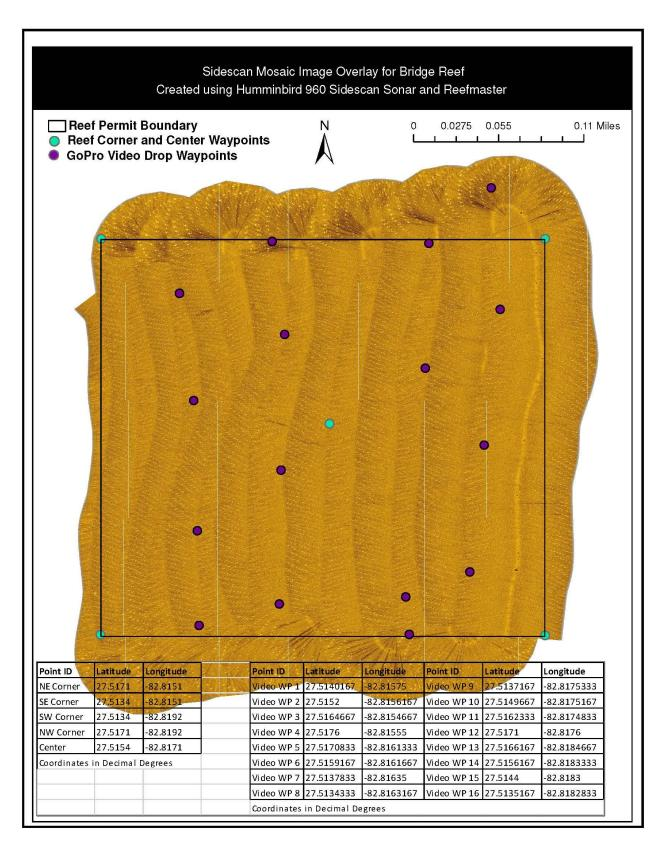


Figure 7. Sidescan mosaic image overlay of proposed Bridge Reef project area.




Figure 8. Sidescan mosaic image overlay with existing conditions images of seafloor at Bridge Reef.